


CITY BUILDING + PLACE MANAGEMENT

MANAGING ENTITY FOR THE DDA + MNTIFA + DID

STAFF OF 14 + AMBASSADOR TEAM















































RECOVERY PHASE (JUNE - PRESENT)

ROLE OF DOWNTOWN GRAND RAPIDS INC DURING COVID-19

RISK

- >> AMBASSADOR TEAM: SANITIZING HIGH-TOUCH LOCATIONS
- >> ADDING HAND SANTIZING STATIONS DOWNTOWN
- >> AMPLIFIED PUBLIC HEALTH MESSAGES THROUGH OUR SOCIAL NETWORKS

ECONOMIC

- >> CITY & COUNTY TASK FORCES
- >> MONTHLY PARKING FEE REDUCTIONS

MARKETING

- >> COVIDWM.ORG
- >>LOVELOCALGR.ORG

EVENTS (VIRTUAL)

>> RELAX @ ROSA HOME



• •• DEMONSTRATIONS

ECONOMIC

- >>SOCIAL ZONES
- >>SOCIAL DISTRICTS

FY20 IMPROVEMENTS

- >> PEDESTRIAN AND BIKE INFRASTRUCTURE IMPROVEMENTS (RESILIENCY EFFORTS)
- >> CONTINUED WORK ON PROJECT IMPLEMENTATION (NOT LOSING SITE OF THE BIG PICTURE)

VAN ANDEL ARENA PLAZA

DIVISION AVENUE RECONSTRUCTION

PORTLAND LOO PUBLIC RESTROOM


POP-UP SKATE PARK

EVENTS

- >> POP-UP PERFORMERS IN SOCIAL ZONES
- >> RETURN TO RELAX @ ROSA



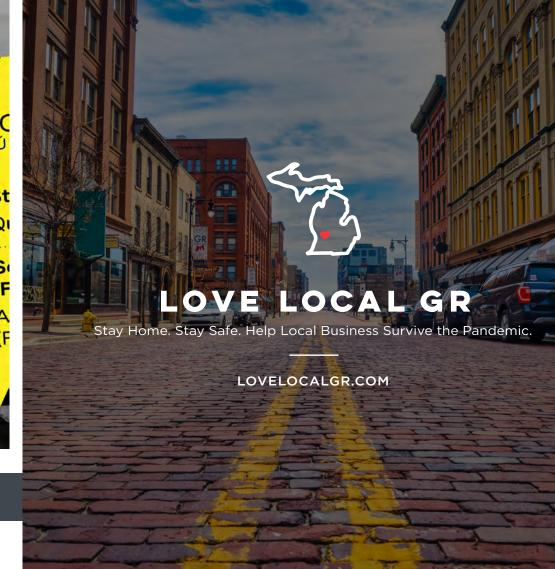
RESPONSE











THE ROLE OF A DDA DURING THE COVID-19 OUTBREAK

MICHIGAN MUNICIPAL EXECUTIVES SUMMER WORKSHOP

RECOVERY

















RECOVERY













RECOVERY

MONROE NORTH SOCIAL ZONE

ZONE BOUNDARIES (approximate - refer to next pages for more detail): LEONARD STREET TO I-196 EAST SIDE OF GRAND RIVER TO IONIA AVENUE

POTENTIAL BUSINESS IMPACT (approximate)

15 BARS + RESTAURANTS + COFFEE SHOPS **5 RETAIL + SERVICE ESTABLISHMENTS**

ZONE IS COMPLETELY WITHIN THE DDA BOUNDARY AND INCLUDES THE MNTIFA BOUNDARY

BRIDGE STREET SOCIAL ZONE

ZONE BOUNDARIES (approximate - refer to next pages for more detail): BRIDGE STREET FROM SEWARD AVENUE TO WEST SIDE OF GRAND RIVER

POTENTIAL BUSINESS IMPACT (approximate) 13 BARS + RESTAURANTS + COFFEE SHOPS

4 RETAIL + SERVICE ESTABLISHMENTS

ZONE IS COMPLETELY WITHIN THE DDA BOUNDARY

CENTER CITY SOCIAL ZONE

ZONE BOUNDARIES (approximate - refer to next pages for more detail): I-196 TO FULTON STREET AH-NAB- AWEN PARK TO EAST PARK PLACE

POTENTIAL BUSINESS IMPACT (approximate)

65 BARS + RESTAURANTS + COFFEE SHOPS 20 RETAIL + SERVICE ESTABLISHMENTS

ZONE IS COMPLETELY WITHIN THE DDA BOUNDARY

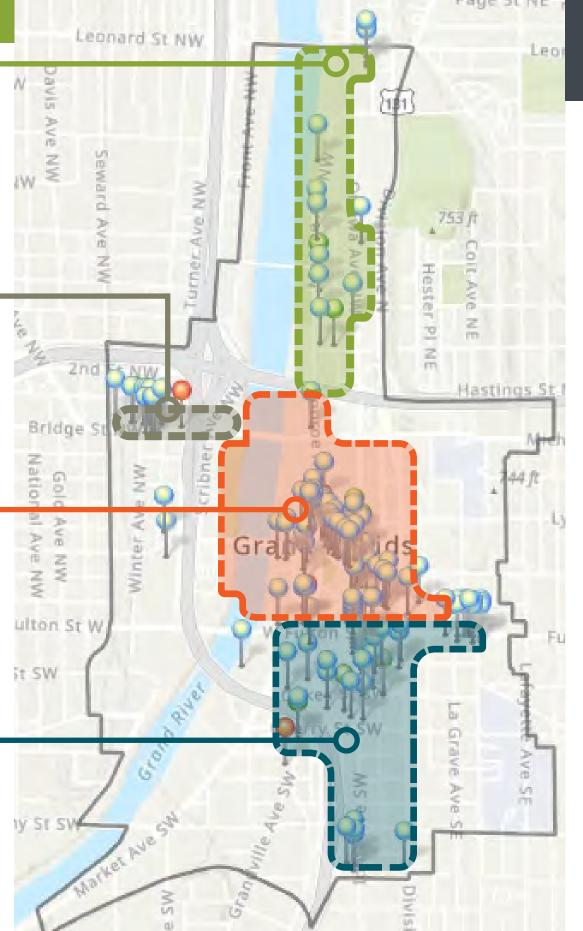
HEARTSIDE SOCIAL ZONE

ZONE BOUNDARIES (approximate - refer to next pages for more detail): FULTON STREET TO LOGAN STREET GRANDVILLE AVENUE TO DIVISION AVENUE

POTENTIAL BUSINESS IMPACT (approximate)

40 BARS + RESTAURANTS + COFFEE SHOPS 15 RETAIL + SERVICE ESTABLISHMENTS

ZONE IS COMPLETELY WITHIN THE DDA BOUNDARY



DOWNTOWN GR SOCIAL ZONES

SUMMARY

4 SOCIAL ZONES CONSISTING OF **ONLY** PUBLIC PROPERTY (STREETS, SIDEWALKS, AND PARKS) WITHIN THE DDA AND INCLUDING THE MNTIFA

APPROXIMATE BUSINESS IMPACT:

- >> 133 BARS + RESTAURANTS + COFFEE SHOPS
- >> 44 RETAIL + SERVICE ESTABLISHMENTS

ZONES ARE CONTIGUOUS AND CONNECTED

EACH ZONE HAS FLEXIBLE INTERVENTIONS AT THE BLOCK LEVEL TO ASSIST BUSINESS **RECOVERY**

INTERVENTIONS ARE UNDERSTOOD TO BE FLEXIBLE AND ADAPTABLE AS SITUATIONS CHANGE

INTERVENTIONS INCLUDE:

- >> OUTDOOR RESTAURANT AND BAR **SEATING, INCLUDING:**
 - FOOD HALL / OPEN SEATING
 - RESTAURANT SPECIFIC SEATING
- >> OUTDOOR RETAIL AND SALES
- >> OUTDOOR FITNESS, INCLUDING PROGRAMS AND CLASSES FROM STUDIOS AND GYMS LOCATED IN THE ZONE OR OTHER DOWNTOWN SOCIAL **ZONES**



RECOVERY: SOCIAL ZONES





















